

PT LT 7 Smiths Bay Lot, Smiths Bay, ON

40644184

\$ \$89,000

Smiths Bay

9.6 Acres

Located in Smith's Bay, just north of Jones Falls Road, this water access lot has acreage, privacy, mature trees and over 1300 feet of shoreline.

The waterfront is natural along the eastern shoreline and becomes shallower back further in the bay. This waterbody is part of the Rideau Canal System and gives the new owner endless boating opportunities along this Heritage waterway. Being sold along with this lot are two small islands and a 1.4 acre lot along the north side of Jones Falls Road. This lot has two hydro towers located on it and it has steep access from the road. The water access lot could be a great spot for a small cabin, bunkie or camp site.







PT LT 7 Smiths Bay Lot Smiths Bay, ON

Features	3
Map Location	5
Interactive Links	6
MLS Listing	7
Contact Information	8







Features

- The waterfront is natural along the eastern shoreline and becomes shallower back further in the bay.
- This waterbody is part of the Rideau Canal System and gives the new owner endless boating opportunities along this Heritage waterway.
- Being sold along with this lot are two small islands and a 1.4 acre lot along the north side of Jones Falls Road.
- This lot has two hydro towers located on it and it has steep access from the road.
- The water access lot could be a great spot for a small cabin, bunkie or camp site.

Directions

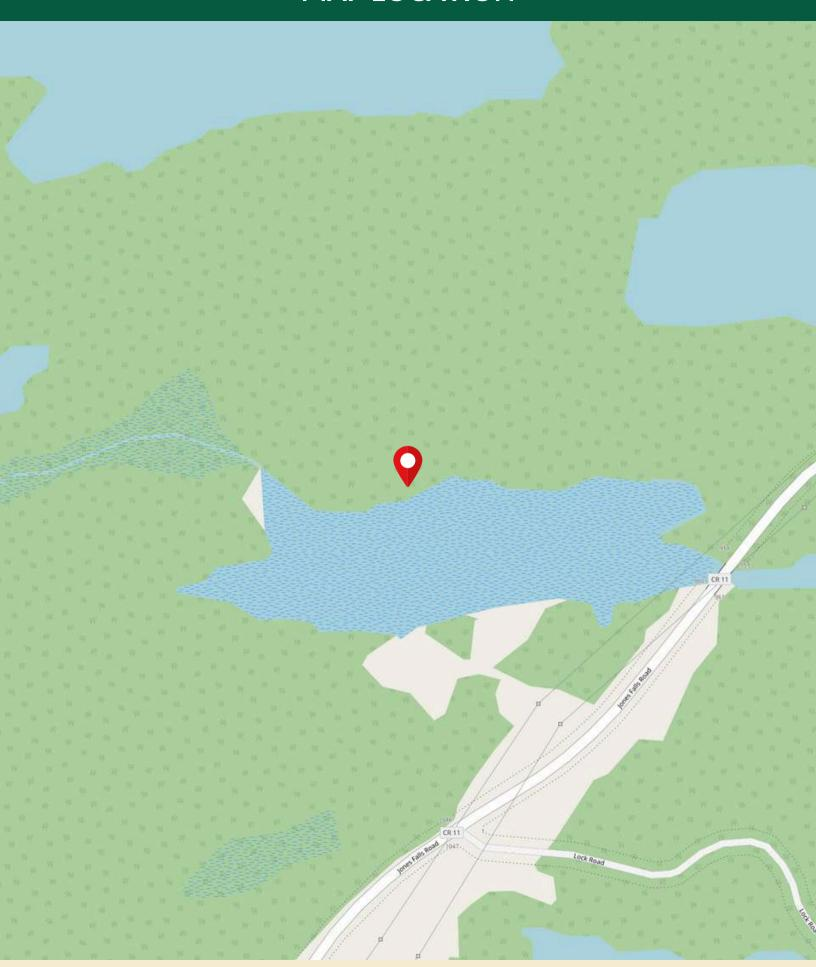
• Highway 15 to Jones Falls Road, follow to sign property on the north side of Smiths Bay.

Taxes (2022): \$3,225




This information is believed to be accurate but is not warranted. Buyers to verify accuracy of all information.

MAP LOCATION



INTERACTIVE LINKS

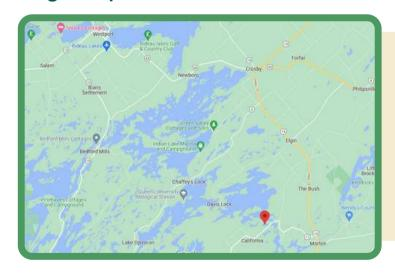
Aerial Video





Scan the QR Code or Visit: https://youtu.be/p-TNv_8stjc

Google Map





Scan the QR Code or Visit: https://goo.gl/maps/pQqMep6gTRQs QbG89

MLS LISTING

PT LT 7 SMITHS BAY LOT, Rideau Lakes, Ontario K0G 1E0

Listing

Client Full Active / Land

PT LT 7 SMITHS BAY LOT Rideau Lakes

Listing ID: 40644184 Price: \$89,000/For Sale



Leeds and Grenville/Rideau Lakes/Rideau Lakes

Water View: Direct Water View

1372.00

Frontina:

Water Treatment:

Location:

Deposit:

None

Rural

None/

5,000

Environmental Audit/Phase:

South

Residential

Water Body: Smiths Bay Type of Water: Bay

Tax Amt/Yr: \$3,409/2023

Zoning: Devel Chra Pd: Official Plan: Site Plan Apprv:

Trans Type: Sale Acres Range: 5-9.99 1,378.80 Frontage: Lot Dimensions:

1,378.8 x 937.4 Lot Irregularities: lot size per

geowarehouse but may vary

Lot Shape: Irregular Common Interest: Freehold/None Tax Amt/Yr: \$3,409/2023

South

Remarks/Directions

Public Rmks: Located in Smith's Bay, just north of Jones Falls Road, this water access lot has acreage, privacy, mature trees and over 1300 feet of shoreline. The waterfront is natural along the eastern shoreline and becomes shallower back further in the bay. This water-body is part of the Rideau Canal System and gives the new owner endless boating opportunities along this Heritage waterway. Being sold along with this lot are two small islands and a 1.4 acre lot along the north side of Jones Falls Road. This lot has two hydro towers located on it and it has steep access from the road. The water access lot could be a great spot for a small cabin, bunkie or camp site.

Directions: Highway 15 to Jones Falls Road, follow to sign property on the north side of Smiths Bay.

Waterfront

Waterfront Type: **Direct Waterfront** Waterfront Features: Water Access

Dock Type: None

Shoreline:

Shore Rd Allow: None Island Y/N: Yes

Property Access: Municipal Road

Area Influences:

View:

None

Topography:

Wetlands, Wooded/Treed

Restrictions:

Unknown

Land Information

Exterior

Utilities: Water Source: None Well Testing:

Services: None

Parcels:

Legal Desc:

Zoning: Assess Val/Year:

PIN:

ROLL:

Acres Clear:

Lot Front (Ft): 1,378.80

Acres Waste:

Lot Depth (Ft): 937.40

Acres Workable: Lot Size:

9.60 Acres

Frontage:

Exposure:

Property Information

PT LT Con 7 South Crosby PT 1 28R11936; T/W LR 158471; Rideau Lakes RU Survey:

\$290,000/2016 Hold Over Days: 442890453 PIN 2: 083183604126620 Occupant Type:

Possession/Date: Other/

- Brokerage Information

List Date: 09/14/2024

Royal LePage ProAlliance Realty, Brokerage List Brokerage:

Source Board: Kingston and Area Real Estate Association

Prepared By: Tammy Gurr, Broker Date Prepared: 09/16/2024

Information deemed reliable but not guaranteed. CoreLogic Matrix POWERED by itsorealestate.ca. All rights reserved.



Questions? Contact us:

Tammy & Heath Gurr

Royal LePage ProAlliance Realty, Brokerage







Westport Office: 7 Spring Street, P.O. Box 148, Westport, ON K0G 1X0 www.gurreathomes.com info@gurreathomes.com (613) 273-9595

Kingston Office: 640 Cataraqui Woods Drive Kingston, ON K7P 2Y5